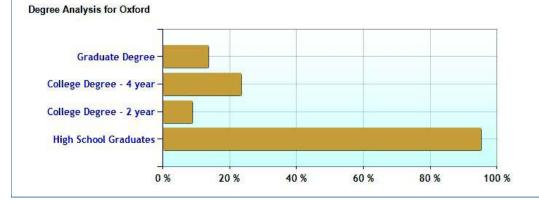
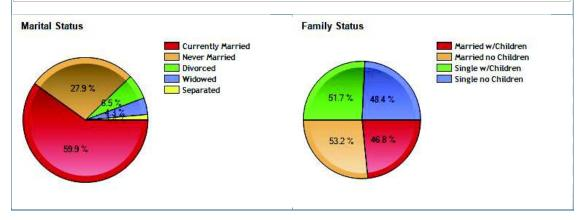


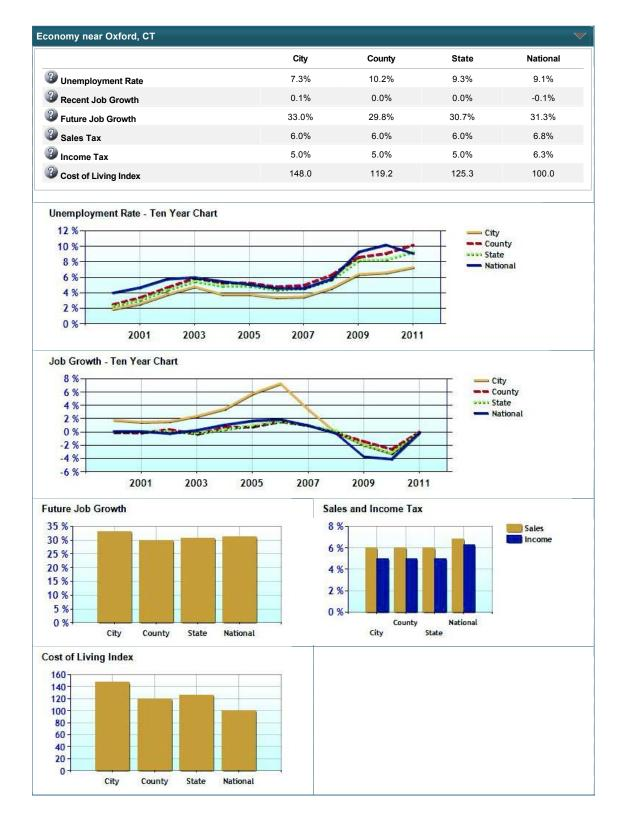
ducation near Oxford, CT					
	City	County	State	National	
High School Graduates	95.2%	88.1%	88.5%	84.7%	
College Degree - 2 year	8.8%	7.6%	7.4%	7.5%	
College Degree - 4 year	23.4%	17.7%	20.1%	17.4%	
Graduate Degree	13.6%	14.3%	15.1%	10.1%	
Expenditures per Student	\$7,221	\$7,787	\$8,058	\$5,678	
Students per Teacher	18.9	15.4	14.5	14.9	
Students per Librarian	526	409	375	803	
Students per Guidance Counselor	0	458	406	513	



Family Facts near Oxford, CT

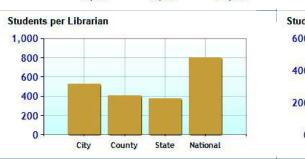
	City	County	State	National
Currently Married	59.9%	45.5%	48.4%	47.2%
Wever Married	27.9%	34.5%	31.5%	31.0%
Divorced	6.5%	9.5%	9.9%	10.6%
Widowed	4.3%	7.0%	6.5%	6.3%
Parated	1.4%	3.4%	3.8%	5.0%
3 Married w/Children	46.8%	43.0%	44.5%	43.0%
3 Married no Children	53.2%	57.0%	55.5%	57.0%
3 Single w/Children	51.7%	57.7%	54.8%	56.4%
Single no Children	48.4%	42.3%	45.2%	43.6%



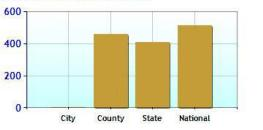


ducation near Oxford, CT					
	City	County	State	National	
High School Graduates	95.2%	88.1%	88.5%	84.7%	
College Degree - 2 year	8.8%	7.6%	7.4%	7.5%	
College Degree - 4 year	23.4%	17.7%	20.1%	17.4%	
3 Graduate Degree	13.6%	14.3%	15.1%	10.1%	
Expenditures per Student	\$7,221	\$7,787	\$8,058	\$5,678	
Students per Teacher	18.9	15.4	14.5	14.9	
Students per Librarian	526	409	375	803	
Students per Guidance Counselor	0	458	406	513	

Expenditures per Student National State County City \$0 \$4,000 \$8,000 \$2,000 \$6,000 \$10,000 Students per Teacher







High Schools near Oxford, CT				V
School	Grades	Students	P/T Ratio	Zipcode
Seymour High School	09-12	793	14.8	06483
(* = alternative school)				

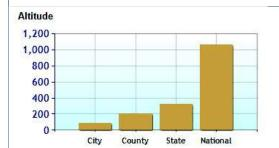
Middle Schools near Oxford, CT				~
School	Grades	Students	P/T Ratio	Zipcode
Great Oak School	06-08	490	14	06478
Seymour Middle School	06-08	570	12.9	06483

lementary Schools near Oxford, CT				
School	Grades	Students	P/T Ratio	Zipcode
Quaker Farms School	PK-02	573	18.8	06478
Oxford Center School	03-05	533	16.4	06478
Bungay School	KG-05	576	16.7	06483
Anna L. Lopresti School	KG-05	320	13.7	06483
Paul Chatfield School	PK-05	309	14.3	06483

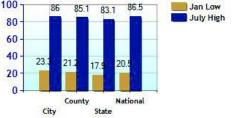
Ungraded Schools near Oxford, CT				
School	Grades	Students	P/T Ratio	Zipcode
Oxford High School	-	0	0	06478

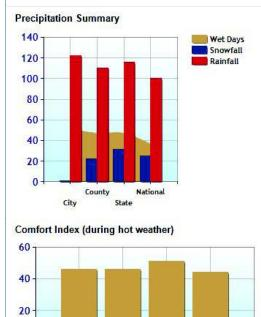
The data included herein is a compilation of many disparate datasets obtained from various sources. <u>Click here</u> for a complete list of data sources. We use our best efforts to present the most accurate and up-to-date information, but we are not responsible for the results of any defects that may be found to exist, or any lost profits or other consequential damages that may result from such defects. You should not assume that this content is error-free or that it will be suitable for the particular purpose that you have in mind when using it. The owner and operator of the website that displays this data makes no warranty or representation of any kind with respect to the completeness or accuracy of the information included herein.

limate near Oxford, CT					
	City	County	State	National	
Altitude	88	203	319	1,060	
Rainfall (inches annually)	51.1	46.9	46.9	36.5	
Snowfall (inches annually)	0.7	22.3	31.2	25.0	
January Avg. Low Temp	23.3	21.2	17.9	20.5	
July Avg. High Temp	86.0	85.1	83.1	86.5	
Days of Precipitation Annually	122	110	116	100	
Days Mostly Sunny Annually	206	204	194	205	
Comfort Index (during hot weather)	46	46	51	44	



Temperature Extremes





0 -

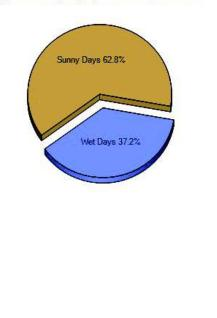
City

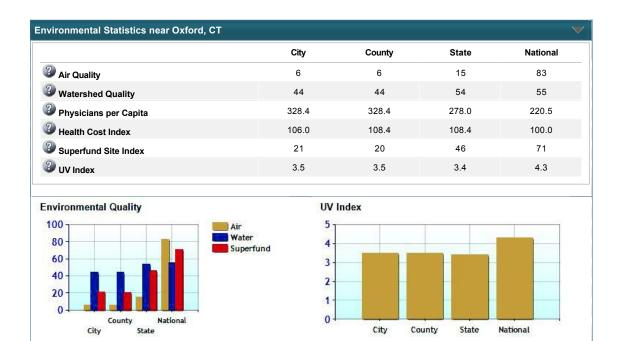
County

State

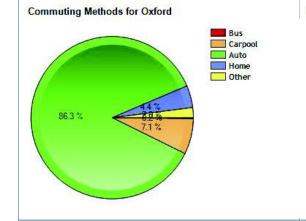
National

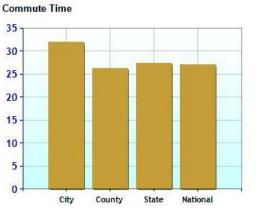
Sunny and Cloudy Days per Annum for Oxford



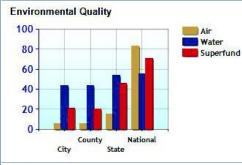


Commute near Oxford, CT					
	City	County	State	National	
Commuting by Bus	0.2%	3.7%	5.1%	2.9%	
Commuting by Carpool	7.1%	8.7%	8.4%	11.4%	
Commuting by Auto	86.3%	80.4%	74.1%	74.2%	
Commute Time	32.0	26.3	27.4	27.1	
Working at Home	4.4%	2.8%	4.8%	5.2%	

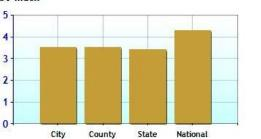


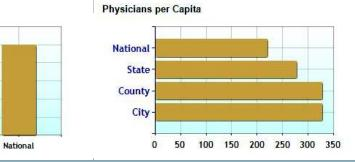


Health near Oxford, CT City County State National Air Quality 6 6 83 15 Watershed Quality 44 44 54 55 Physicians per Capita 328.4 328.4 278.0 220.5 Health Cost Index 106.0 108.4 108.4 100.0 Superfund Site Index 21 71 20 46 UV Index 3.5 3.5 3.4 4.3



UV Index





Health Cost Index

City

State

County

120 100

80

60

40

20 -0 -